UC Davis

San Francisco Estuary and Watershed Science

Title

Holocene Climates and Connections between the San Francisco Bay Estuary and its Watershed: A Review

Permalink

https://escholarship.org/uc/item/61j1j0tw

Journal

San Francisco Estuary and Watershed Science, 5(1)

Authors

Malamud-Roam, Frances Dettinger, M Ingram, B. Lynn et al.

Publication Date

2007

DOI

10.15447/sfews.2007v5iss1art3

Copyright Information

Copyright 2007 by the author(s). This work is made available under the terms of a Creative Commons Attribution License, available at https://creativecommons.org/licenses/by/4.0/

Peer reviewed



Holocene Climates and Connections between the San Francisco Bay Estuary and its Watershed: A Review

Frances Malamud-Roam*, University of California, Berkeley Michael Dettinger, U.S. Geological Survey, La Jolla B. Lynn Ingram, University of California, Berkeley Malcolm K. Hughes, University of Arizona, Tucson Joan L. Florsheim, University of California, Davis

*Corresponding author: fmalamud@eps.berkeley.edu

ABSTRACT

Climate across the watershed of the San Francisco Bay Delta-Estuary system varies on a wide range of space and time scales, and affects downstream estuarine ecosystems. The historical climate has included mild to severe droughts and torrential rains accompanied by flooding, providing important lessons for present-day resource managers. Paleoclimate records spanning the last 10,000 years, synthesized across the Estuary, watershed, and key regions beyond, provide a basis for increased understanding of how variable California's climate can be and how it affects the Bay Delta system.

This review of paleoclimate records reveals a gradual warming and drying in California from about 10,000 years to about 4,000 years before present. During this period, the current Bay and Delta were inundated by rising sea level so that by 4,000 years ago, the Bay and Delta had taken on much of their present shape and extent. Between about 4,000 and 2,000 years ago, cooler and wetter conditions prevailed in the watershed, lowering salinity in the Estuary and altering local ecosystems. Those wetter conditions gave way to increasing aridity during the past 2,000 years, a gen-

eral trend punctuated by occasional prolonged and severe droughts and occasional unusually wet, cool periods. California's climate since A.D. 1850 has been unusually stable and benign, compared to climate variations during the previous 2,000 or more years. Thus, climate variations in California's future may be even more (perhaps much more) challenging than those of the past 100 years. To improve our understanding of these past examples of climate variability in California, and of the linkages between watershed climate and estuarine responses, greater emphases on paleoclimate records in and around the Estuary, improved temporal resolutions in several record types, and linked watershed-Estuary paleo-modeling capabilities are needed.

KEYWORDS

San Francisco Bay Estuary, climate, climate variability, paleoclimate, drought, flooding

SUGGESTED CITATION

Malamud-Roam, Frances, Michael Dettinger, B. Lynn Ingram, Malcolm K. Hughes, and Joan L. Florsheim.

Holocene Climates and Connections between the San Francisco Bay Estuary and its Watershed. San Francisco Estuary and Watershed Science. Vol. 5, Issue 1 (February 2007). Article 3.

http://repositories.cdlib.org/jmie/sfews/vol5/iss1/art 3

INTRODUCTION

The San Francisco Bay-Delta system forms a transition zone where freshwater runoff from upland watersheds, including the Sierra Nevada to the east and the Coastal Ranges to the west, meets and intermingles with ocean water to yield variably salty waters. Salinity in the estuary fluctuates seasonally and from year to year in response to climatic variations and the management of upstream reservoirs and diversions of freshwater (DWR 1993; Peterson et al. 1995; Knowles 2002). These salinity variations are pivotal to the Bay-Delta water management programs with goals of improving water-supply reliability, restoring ecosystems in and around the Estuary, and improving water quality (CALFED 2001). Efforts to achieve these goals, in the long run, will depend-among many other natural and engineering factors-on the robustness of present-day decisions and actions to the considerable buffeting that California's highly variable climate will impose on its water-resource and ecological systems in coming decades and centuries.

The watershed that drains to the Bay and Delta encompasses much of central California, including the Central Valley, Sierra Nevada, and Coastal Ranges. This broad, north-south trending watershed is, in most years, wetter in the north and drier in the south. However, it also straddles the transition zone between the wet-Southwest and dry-Northwest influences of the El Niño-Southern Oscillation (ENSO) on western North American precipitation (Cayan and Webb 1992). Central California is similarly the transition zone for the multi-decadal ENSO-like expressions of the Pacific Decadal Oscillation (PDO) (Mantua et al. 1997), and for other shorter and (especially) longer term climatic influences that are less understood. Superimposed on these natural climate fluctuations are recent warming trends in winter-spring temperatures (Cayan et al. 2001) and associated snowmelt and streamflow timing trends (Roos 1991; Dettinger and Cayan 1995; Mote

2003; Stewart et al. 2005). These trends may be harbingers for future global warming effects in the state, effects that will bring great challenges to the state's resource managers over the next 50 to 100 years. On even longer time scales, recent studies of California's paleoclimatic past also provide worrying evidence that the erratic precipitation regimes that have been observed (and largely accommodated) in California during the past century have been—by and large—benign and small in comparison to natural precipitation variations over the past 1,000 years or more (e.g., Meko et al. 2001, Ingram et al. 1996c, Stine 1994).

The climate that California will face in the future, and that water resource managers will face during the next 30-year planning period, is likely to reflect some combination of the kinds of climate (and runoff) variability described by California's paleoclimatic proxies (e.g., as described in this review), variations like those observed during its historical period (e.g., NRC 1999), and variations like those projected by current models of global climate change induced by human activities (e.g., Hayhoe et al. 2004). These climate variations need to be characterized (monitored, predicted, or reduced to statistical distributions, depending on application) to the extent possible, to provide the soundest possible scientific and engineering basis for upcoming decisions regarding the future of resource systems in the San Francisco Bay-Delta, and associated watershed region.

This paper provides a review of the scientific literature regarding California's climate during the past several thousand years, and a summary of available paleoclimatic proxies and resources for characterizing the natural climate of the Sacramento-San Joaquin Bay-Delta and its watershed. The range of variability within this natural climate will still exist even under projected global changes, and will still need to be accommodated in planning for future population growth and environmental needs. Following a discussion of the paleoclimatic "archives" available to describe the state's past climate variations, key points from the paleoclimatic history of the Estuary and watershed are reviewed. The Bay and Delta have been changed substantially in the time since Europeans first settled in California, and those changes have modified the ways that the systems experience and respond to climate

variations. In particular, the vast marshlands that once surrounded the Bay-Delta, and which contained rich paleo-environmental archives have largely been lost to development, or cut off from tidal inundation (Nichols et al. 1986). We do not focus on those modern changes here (except for a discussion of how sediments and flood flows have been changed), nor on how they will affect the future survival of the Bay's ecosystem under future climate scenarios. Such impacts deserve careful study but are beyond the paleoclimatic aspirations of this review. In the concluding section of this paper, recommendations for additional paleoclimatic studies are offered. A much more detailed description of the archives and past variations in climate is provided by Malamud-Roam et al. (2006).

DISCUSSION

Available Paleoclimate Archives

Climate researchers can derive records of past climate conditions in California from natural archives. Most common among these are tree rings and accumulated sediment deposits. Paleoclimate records from the San Francisco Bay Estuary (including both Bay and Delta) and its larger watershed region provide the basis for characterizing the natural variability of precipitation and runoff in California over the past several thousand years. Current climate-change projections indicate that the range of precipitation variations as experienced over the last 100 years of record may increase somewhat as a result of global warming (Nichols et al. 1996). However, resource-management systems will also need to accommodate the even greater range of naturally occurring precipitation variations seen in paleorecords of various kinds, variations that may be presented at almost any time and that are beyond any that resource-management systems have faced during the twentieth century. Such challenges will probably supercede those expected from climate changes associated with the increasing greenhouse-gas concentrations of the twenty-first century, at least in the nearterm (Dettinger 2005). The natural forces that drove California's climate during the past several millennia are not substantially different from the natural forces that have underlain historical fluctuations and that

will continue to impose themselves even under the man-made climate changes of the twenty-first century. To understand and quantify the richer multi-millennial expanse of California's natural range of climate (and runoff) variations, a number of information sources are available. These include sediment cores from ocean, estuary, marshlands and lowland floodplains, tree rings, geomorphic patterns and stratigraphic structures, and lake sediments. Each of these "archives" of paleoclimatic information describes the large fluctuations of climate experienced locally or regionally during the past 4,000 years, and each offers its own unique perspective on those fluctuations and their impacts on the Estuary and watershed.

The San Francisco Bay-Delta catchment is outlined in Figure 1, along with representative locations of paleoclimate archives of particular interest to this review. From beyond the Estuary and its watershed, it is helpful to consider also some key paleoclimate archives from coastal-ocean basins and from the Great Basin east of the Sierra Nevada (Figure 1), because these particular sites reflect large-scale regional climate variations that span and influence the Estuary-watershed area.

Because one purpose of this paper is to characterize the paleoclimatic archives available to decision-makers in the Estuary and watershed, it is worth taking a moment to consider the range and character of the archives shown in Figure 1 from a broad perspective. The geographic distribution and available archives may be characterized in very general terms (Figure 2) as:

- (i) The Sierra Nevada, Coastal Ranges, and from the Great Basin beyond the watershed. Tree rings and lake sediments provide chronologies of past precipitation, temperature, stream flow, and vegetation variations, with time resolutions ranging from annual (tree rings) to decadal (sediments);
- (ii) Central Valley floodplains and foothills above the Estuary. The textures and configurations of flood deposits provide snapshots of high (and low) river stages and discharges, individual floods, and sediment transports and deposition, usually in terms of isolated (often extreme) episodes with timing known only loosely (within time frames on order of a century);

(iii) San Francisco Bay and Delta. Macro- and micro-fossil assemblages, geochemistry, and sediment stratigraphy of sediments on the Estuary floor and from its adjacent tidal wetlands provide long term records of estuarine salinity,

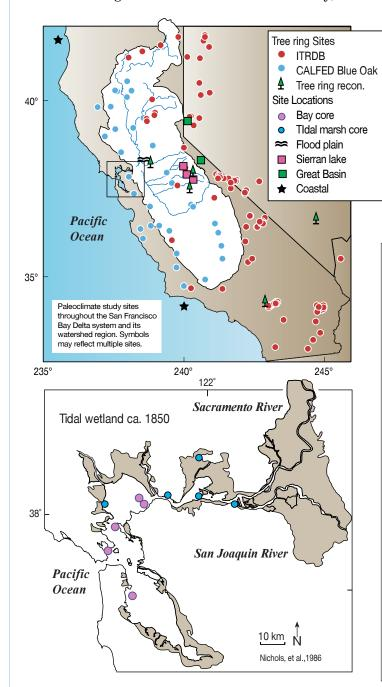


Figure 1. Map of paleoclimate research sites in the San Francisco Bay Estuary and its watershed region, California. Inset shows the San Francisco Bay with study site locations.

- freshwater inflows, sea levels, and sediment transports, with typical time resolutions ranging from decades to centuries; and
- (iv) Coastal-ocean basins. Microfossil assemblages in, and the geochemistry of, unconsolidated sediments on the coastal-ocean basin floors provide proxy (or indirect) measures of sea-surface temperatures, mixing between ocean water layers, and flooding, at a wide range of time resolutions—depending on conditions in the basin sampled and on the methods employed to deconstruct the sedimentary records.

In reality, considerable overlap of archive types exists across the geographic regions, as sedimentary deposits are found in each of these settings, and tree-ring chronologies are being obtained across the full range

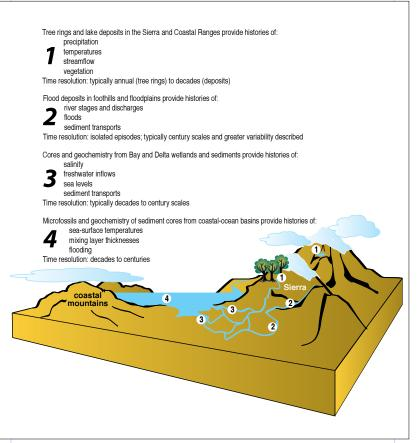


Figure 2. Paleoclimate archives and the types of climate variables they measure available throughout the San Francisco Bay and its watershed region.

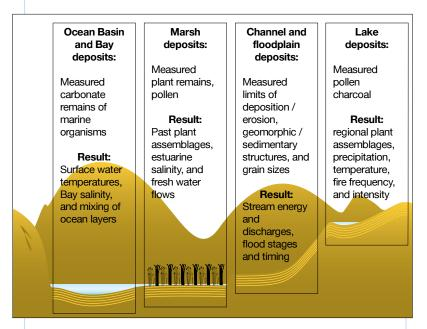


Figure 3. Similar kinds of archives (from Figure 2) are shown with the measured proxy and resulting paleoclimate record.

of elevations (e.g., Stahle et al. 2001). Similarly, technological advances and serendipity may increase the time resolution of some examples from almost any of these archive types. But the simplified distributions shown in Figure 2 are fairly typical, at present, and are indicative of one of the key issues confronting current reconstructions of past climatic influences in the Estuary-watershed system: different paleoclimatic proxies within the system tend to be located in different settings, to describe different aspects of the system, and (often) to describe them at different temporal resolutions.

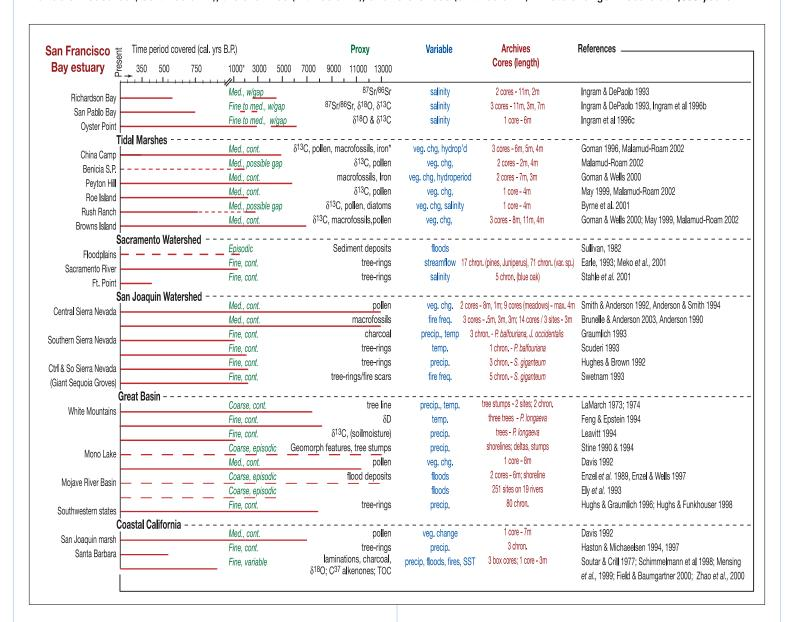
These differences in the paleoclimatic archives from place to place, and from proxy to proxy, extend even to seemingly similar kinds of proxies obtained from different parts of the Estuary-watershed system, as illustrated in Figure 3. Sedimentary compositions, textures, and structures often are used to detect different aspects of past climates, depending on whether they are retrieved from the coastal ocean, marshes, upland floodplains, or highland lakes, in part because they reflect local climate differences and in part because the conditions of their deposition preserve different aspects of climate. These differences are both challenge and opportunity: At present, they can yield

seemingly different stories of the system's past, which we struggle to reconcile. For example, we will review a megadrought that occurred in some parts of the watershed during the thirteenth century A.D. (Stine 1994) but that did not appear in a Sacramento river reconstruction (Meko et al. 2001) and that appeared only weakly in a San Joaquin River reconstruction (Meko et al. 2004). However, when we reconcile the seemingly disparate stories, they provide a single, overarching climate history for the system and deeper understanding of our naturally complex climatic setting. From this, we will obtain both a well cross-validated history and a firmer understanding of how climate influences cascade through the whole system to ultimately impact the "managed" properties like salinity, sediment supplies, and plant and benthic communities.

Table 1 provides a more detailed description of representative (and, in some cases, only) archives available from the various parts of the Estuary-watershed system reviewed for this study. The temporal spans of the various proxies are indicated in the table along the horizontal axis, along with indications of whether the archives produce continuous or episodic records, and the temporal resolution of the archives, e.g., fine (annual to decadal scale), medium (centennial to millennial), and coarse (millennial or greater). The particular proxies used, the climate variables revealed by those proxies, the numbers of archives available and reviewed here, and literature references are also presented. A comprehensive description and review from which this table was extracted is provided by Malamud-Roam et al. (2006).

Clearly, an important distinction between the various proxies is the temporal precision and accuracy with which the climatic events they record can be identified. Chronologies from in-Estuary proxies are generally dated by interpolations between depths with radiocarbon (14C) dates, as are sediment studies in the watershed and coastal regions. Tree-ring studies, by contrast, are generally dated by comparisons of ring patterns among multiple trees at a given site, anchored by patterns from living trees and so give reliable, annual resolutions (Hughes 2002). The comparisons take the form of massively replicated pattern matching, a process known as "cross-dating" (see http://www.ltrr.arizona.edu/treerings.html). Because

Table 1. Paleoclimate records from the San Francisco Bay Estuary and watershed and surrounding regions. Records are organized by region (first column), followed by the temporal coverage of the records (second column), the proxies used (third column), the climate variable measured (fourth column), the archives (fifth column), and references (sixth column). *Note change in scale at 1,000 years BP.



rates of radiocarbon production in the atmosphere have varied during the Holocene, radiocarbon dates are regionally calibrated against calendar dates obtained from tree-ring chronologies (Stuiver and Reimer 1993), and dates from some periods are more accurate than others. Marine-derived carbon requires additional corrections, as the ocean is depleted in radiocarbon relative to the atmosphere due to deepwater circulation (Ingram and Southon 1996; Kennett

et al. 1997). This "reservoir residence" correction is complicated both by regional differences due to ocean mixing and circulation processes (e.g. upwelling of radiocarbon-depleted waters along the coast) (Ingram and Southon 1996) and by temporal variability of the circulations (Kennett et al. 1997; Ingram 1998). Thus, temporal comparisons among the various paleoclimate proxies from the Estuary and watershed cannot be too exacting, and some scatter in the timing of climatic

events described by the various proxies must necessarily be tolerated.

For Estuary and ecosystem management purposes, past salinity and sediment-transport variations may be of most immediate interest; but, in many cases, the coarse temporal resolutions of archives that record salinity and sediment transport may limit some of their usefulness. In contrast, the highly resolved depictions of past precipitation variations that can be obtained from tree rings in the watershed regions may be closer to what a manager would want in terms of temporal resolution, but may not be directly informative about the issues of most immediate interest in the Estuary habitats. This dichotomy has even led to attempts to reconstruct estuarine salinity variations from upland tree-ring thicknesses (Stahle et al. 2001), attempts that were informative but would be enhanced by the development of more direct and highly resolved in-estuary proxies. Thus, to date, the significance and usefulness of available paleoclimate archives has been limited by the lack of an overarching, multi-proxy description of the region's past climates (and climatically driven Estuary conditions). A key unanswered question facing paleoclimate scientists in the Estuary-watershed system is: to what extent do upland proxies (tree rings, flood deposits, etc.) directly or indirectly describe the climatic fluctuations that dictated the ecological, salinity, and sediment-transport conditions expressed in the lowland proxies (e.g., marshland and lowland river sediment cores)? This question becomes most pressing when we note that treering reconstructions of past precipitation and temperature fluctuations are far more common and widespread throughout the watershed system than are sediment cores (Figure 1), while the opposite is the case within the Bay-Delta system itself. Certainly, many of the most startling and disturbing revelations about past climate excursions have derived from tree rings and highly resolved sedimentary proxies from the upper reaches of the watershed and just beyond (e.g., the Medieval droughts detected in Pyramid and Mono Lake sediments and in tree ring records (Stine 1994, Hughes and Funkhouser 1998, 2003). However, the true significance of the challenges that these past-climate variations posed for the Estuary

(and watershed) ecosystems will remain uncertain until the full range of proxies from the system have been integrated more fully than at present.

Holocene Climate Variations

We live in a period between Ice Ages (an interglacial period), characterized by a much warmer climate than prevailed during the Ice Ages. The current interglacial period, known as the Holocene, began approximately 10,000 years ago, by which time most of the world's large ice sheets and mountain glaciers had melted to near their current positions (Fairbanks 1989; Kutzbach et al. 1998; Ruddiman 2001). An abundance of paleoclimate records spanning parts of the Holocene in many parts of California has been published, including tree-ring reconstructions of climate and tree-line elevations in the White Mountains (Hughes and Funkhouser 2003; Hughes and Graumlich 1996; LaMarche 1973, 1974a,b), montane lake and meadow cores in the western Sierra Nevada (e.g. Edlund and Byrne 1991; Anderson 1990; Anderson and Smith 1994; Brunelle and Anderson 2003), Great Basin lake cores (e.g., Benson et al. 2002), tree ring chronologies from central and southern Sierra forests (e.g., Graumlich 1993; Hughes et al. 1996), flood plain stratigraphies (e.g., Shlemon and Begg 1975), estuary and tidal marsh sediment cores (e.g., Ingram and DePaolo 1993; Goman and Wells 2000; Byrne et al. 2001; Starratt 2003, 2004; Malamud-Roam and Ingram 2004, Brown and Pasternack 2004) and ocean cores from coastal basins (e.g., Friddell et al. 2003; Barron et al. 2003) (see Table 1).

Over the course of the Holocene, these paleoclimate archives tell of a wide range of climate variations, summarized in Figure 4. The figure shows a stylized transect from the White Mountains to the Pacific Ocean, and the changes occurring in different parts of the system during key parts of the Holocene; also indicated are the downstream linkages within the system. The most obvious linkages can be seen today in seasonal cycles of salinity within the Bay: copious winter precipitation in the Sierra Nevada results in reduced salinity in the Bay-Delta Estuary followed, in the summer, by peak salinities (Peterson et al. 1989, 1995). Less well understood linkages also exist. Different parts of the watershed often experience different cli-

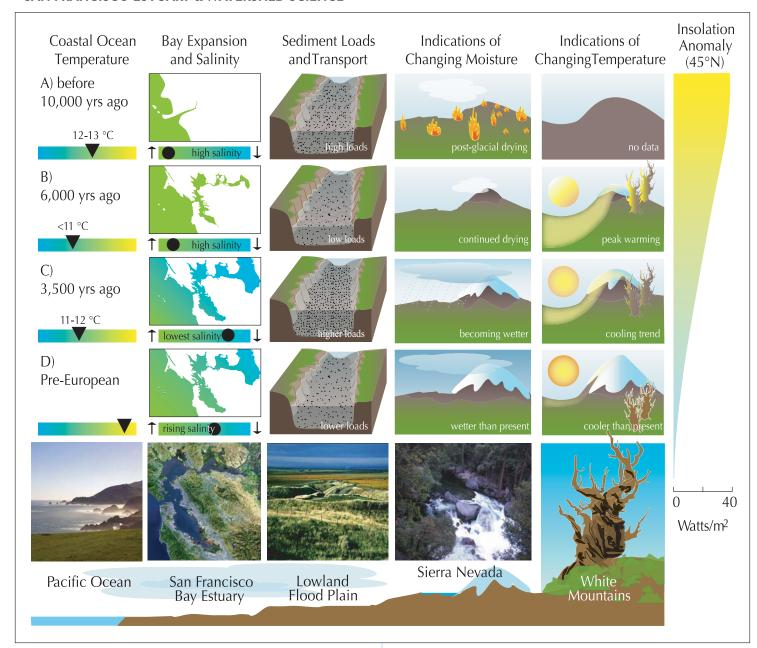


Figure 4. Paleoclimate and spatial linkages in California at periods in the Holocene. A)Before 10,000 years ago, climate in California was cooler than today, but warming and drying, indicated by open vegetation and frequent fires on mountain slopes. Glaciers had melted to their modern elevations, having delivered high sediment loads to lowland areas and the nascent Bay—Delta. Upland fire and sparse vegetation probably continued to deliver relatively high sediment loads to lowland areas. B) 6,000 years ago was the warmest period of the Holocene, as seen in the upslope migration of trees in the mountain ranges. Sediment loads to downstream lowland floodplains were likely low; ocean surface temperatures off the coast were also warm. C) 3,500 years ago, climate in California was cooler and wetter, seen in mountain vegetation changes. Sediment loads, associated with increased storm frequency, increased, and the Bay became fresher. D) Present conditions throughout the study region have been strongly influenced by human activities in the last century, though the Bay estuary is shown at its peak extent ca. 1850 A.D. Climatic conditions have included brief though severe droughts, but climate has overall been benign, and slightly wetter than in preceding centuries. Sources: White Mountains (LaMarche 1973, 1974a); Sierra Nevada (Edlund 1996; Anderson & Smith 1994); Sediment loads; Bay estuary (Atwater 1979; Goman & Wells 2000; Ingram et al. 1996a,b); coastal ocean temperatures (Friddell et al. 2003).

matic variations, and it is the combined effects of these differing climates that are reflected in Estuary tidal marsh deposits, in proportions determined by local marsh ecology. This section will first provide a general overview of Holocene climate history, followed by a more detailed discussion of the later part of the Holocene, for which we have the most complete paleoclimate records. Superimposed upon this climate history is a history of human occupation in California, which, while not the focus of this paper, will be touched upon when relevant, as humans have been both influenced by climate and have become increasingly dominant influences upon the Bay-Delta natural system. Finally, we will examine regional links to global climate that we are coming to understand from the combination of paleoclimate and modern climate records.

The early Holocene (Figure 4, upper panel) was characterized by warm temperatures and decreasing moisture availability, as the Earth shook off the mantle of continental glaciers and ice caps from the preceding Ice Age. Solar insolation on the midlatitudes of the Northern Hemisphere reached its summer maximum (far left of Figure 4; Brunelle and Anderson 2003) and remained high until ca. 8,000 years ago, after which insolation began to decline towards present values. The western slopes of the Sierra Nevada were in early stages of an ecological succession (recovery) following the recession of glaciers; climate conditions were cooler than twentieth century values, but becoming warmer and drier (Edlund and Byrne 1991; Anderson 1990; Porinchu et al. 2003). Fires were frequent (Brunelle and Anderson 2003; Edlund and Byrne 1991) and played an important role in that succession (Anderson 1990; Edlund 1996). At this time, the Estuary was in its infancy: sea level was rising rapidly, but had only just entered through the Golden Gate. Many parts of today's Estuary-such as Suisun Bay, San Pablo Bay and South Bay-were river valleys (Atwater 1979).

Warming continued, so that temperatures reached a maximum in the middle Holocene, around 5,000 to 6,000 years ago (Figure 4, middle panel). In the White Mountains, the Bristlecone-pine tree line moved upslope to higher elevations than at any time since (LaMarche 1973, 1974a), and Sierran meadow and lake cores indicate that other warm-loving tree species

moved up-slope as well (Edlund 1996; Anderson and Smith 1994). Conditions became drier as well, so that lakes on the eastern side of the Sierran range, in its rain shadow, shrank considerably; e.g., Pyramid and Owens Lakes (Benson et al. 2002). Modern river-floodplain systems began to develop in the Central Valley as sediment deposition at the foot of the Sierra and Coastal Ranges formed geomorphic features such as flood basins in low lying areas between older rangefront alluvial fans and natural levees along the Sacramento River (Gilbert 1917). Sea level, by this time, had risen high enough so that the outlines of the modern Bay-Delta Estuary were complete, and it was also at this time that the previously rapid rate of sealevel rise dropped to less than 20 cm per 100 years-a pace slow enough to allow tidal marshes to form around the edges of the Estuary (Atwater 1979; Goman and Wells 2000).

Following the mid-Holocene period of peak warmth, significant changes in climate are indicated by paleoclimate archives throughout the study region, from highand low- altitude sites, from the White Mountains to the San Francisco Bay, in indicators of vegetation change, tree growth, lake level changes, and sedimentary sequences (Figure 4, lower panel). Paleoclimate records that describe part or all of the past 4,000 years have been recovered from locations in most of the study region (Table 1), and, in virtually every area, a cooling trend accompanied by increased moisture availability was underway at about 3,800 years ago. For example, in the White Mountains, studies of past tree lines and tree-ring widths (LaMarche 1973 1974a, b) show tree line retreating down slope in response to cooling, and tree rings in lower elevation bristlecone pines were wider in response to increased moisture (LaMarche 1974a). Playa sediments from the Mojave Desert indicate the presence of shallow lakes around 3,620 years ago, implying very wet conditions (Enzel et al. 1989). Pollen and other macrofossil evidence from lake and meadow deposits from the Sierra Nevada reflect trends toward cooler and moister conditions (e.g., Edlund 1991 and 1996; Edlund and Byrne 1991; Anderson 1990; Anderson and Smith 1994). Sierra Nevada lake sediments indicated that this trend may have intensified around 3,700 - 3,000 years ago (Smith and Anderson 1992), when the incidence of forest fires declined (Brunelle and Anderson 2003).

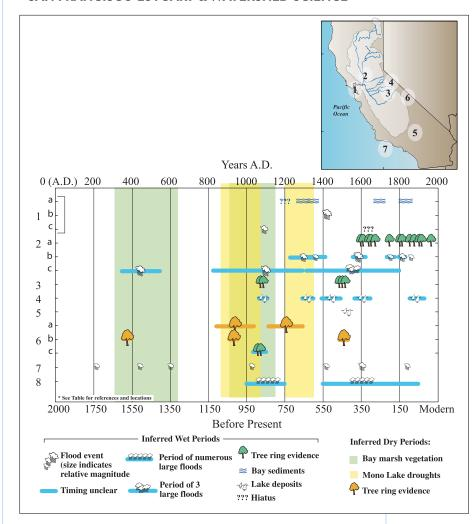


Figure 5. Evidences of extreme climate events of the late Holocene. Climatic events are indicated by symbols, with references enumerated on the Y-axis and shown on accompanying map. References are provided in Table 2; prolonged droughts are indicated by vertical color shading. Bay sediment records with hiatus indicated represent gaps in the chronology, possibly due to extreme flooding event that eroded sediments.

This period of relatively moist conditions is also evidenced downstream in the Bay–Delta Estuary (Figure 4). Every core collected, to date, from the Bay (Ingram and DePaolo 1993; Ingram et al. 1996 b,c) contains sedimentary and geochemical indications of higher freshwater inflows after 4,000 years ago. The indications include high sediment loads delivered to San Pablo Bay by greater river flows (Ingram and DePaolo 1993; Ingram et al. 1996b) and shifts in oxygen isotopes associated with increased freshwater inflow

(Ingram et al. 1996b, c). The isotope record cannot easily be used to reconstruct paleotemperatures of the estuarine waters, but changes in foraminiferal assemblages from South San Francisco Bay at this time suggest the Estuary's water was cooler than during earlier periods in the Holocene (McGann et al. 2002). On the surrounding marshlands, pollen and isotopic compositions (Byrne et al. 2001; Goman and Wells 2000; Malamud-Roam and Ingram 2004; Malamud-Roam 2002) and diatom records (Starratt 2003, 2004) from tidal marsh cores indicate that plant assemblages were responding to estuarine salinity changes with a shift towards inclusion of more brackish and freshwater adapted species, and consequently towards greater diversity. The change to wetter conditions may have been abrupt; sedimentary evidence from several marsh sites indicates that an extremely large flood washed through the Estuary, carrying high and coarse-grained sediment loads around 3,600 years ago (Goman and Wells 2000). The development of marshes around the Estuary under these wetter conditions resulted in richly productive ecosystems that provided important new food supplies to native Americans. The shores became a "landscape of shell

mounds" at about this time (Fagan 2003; Lightfoot 1997). For example, this is the period when the West Berkeley Shell Mound grew most rapidly (Ingram 1998). Similarly, in the Central Valley and foothills, this was a period of great population expansion and marked the establishment of acorn-harvesting cultures that would characterize and sustain many native Californian communities for millennia to come (Fagan 2003).

The generally cooler and wetter period appears to have ended about 2,000 years ago, when conditions became more arid. Using the changing upper and lower treelines of bristlecone pines in the White Mountains, in combination with tree-ring width chronologies, to infer concurrent temperature (upper tree line) and moisture (lower tree line) variations,

LaMarche (1973 1974a, b) reconstructed a 5,500-year history of climate variations. The reconstructions show trends towards progressive cooling and drying of the region during the last 2,000 years, punctuated by both temperature and precipitation excursions, which LaMarche (1974a) referred to as "climate anomalies." Paleoclimate records from throughout the watershed and Estuary reflect the same cooling, drying trends and similar fluctuations of both during the past 2,000 years. Figure 5 (with references in Table 2) compares records of extreme climate events from throughout California. The most severe climate anomalies were two pronounced and prolonged droughts dramatically illustrated by submerged tree stumps and geomorphic indications of extreme lake-level fluctuations at Mono Lake (Stine 1990; 1994). The Mono Lake fluctuations, along with similar evidence from other eastern Sierra Nevada lakes and from the Walker River on the east side of the Sierra Nevada, strongly reflect two extreme droughts, one lasting from about 900 to 1150 AD and the other from 1200-1350 AD (Stine 1994). Evidence of these droughts is also found in tree rings (Hughes and Graumlich 1996; Hughes and Funkhouser 1998) and lake sediments throughout the Great Basin (Benson et al. 2002). As will be discussed further below, within the Bay-Delta watershed, a tree-ring reconstruction of San Joaquin River flows (Meko et al. 2002, 2004) seems to reflect these droughts considerably more than did a reconstruction of Sacramento River flows (Meko et al. 2001). The reconstructions of the Sacramento and, even more so, the San Joaquin River flows indicate

Isotopic compositions from Estuary sediments deposited beginning about 2,000 years ago show increasing salinity in the Bay (above what would be expected from sea level rise alone) punctuated by a variety of

that droughts of varying duration were more common

before 1400 AD than after.

Table 2. Summary of evidence for very wet episodes during the late Holocene.

D.	Reference	Location	Year	Description
la	Ingram et al. 1996c	San Francisco Bay	1270-1380, 1675-1730,	High inflow
			1800-1860	
			1200	Top of unconformity
1b	Goman and Wells, 2000	San Francisco Bay	1420	Browns Is Flood
1c	Malamud-Roam, 2002	San Francisco Bay	1090	China Camp flood,
			1645	unconformity (Benicia core
2a	Earle, 1993	Sacramento River	1597-1613, 1641-1657,	High flow
			1664-1675, 1725-1735,	
			1741-1754, 1798-1821,	
			1854-1869, 1874-1887,	
			1891-1916, 1962-1973	
2b	Sullivan, 1982	Sacramento River	1235-1360	large flood
			1295-1410	flood
			1555-1615	largest flood
			1750-1770	flood
			1810-1820	large flood
			1861	Historic flood
2c	USBR, 2002	American River	350-550	1 flood larger than historic
				gauge records
			825-1300	l very large flood
			1300-1800	3 floods larger than historic
				records
3	Graumlich, 1993	So. Sierra	1071-1090, 1478-1527	high precipitation
4	Stine, 1990	Mono lake	1084	Post Office High Stand
			1270-1345	Rush Delta High Stand
			1400-1485	Danberg Beach H.S.
			1575-1650	Clover ranch H.S.
			1857-1919	Historic High Stand
5	Enzel et al. 1989	Mojave Desert	1527	Silver lake deposits
6a	LaMarche, 1974a	White Mts	850-1050,	Tree rings
			1120-1300	
6b	Hughes & Graumlich,	White Mts	917-966, 1494-1543,	Periods of intense drought
	1996,		368-418	(50 yr, top 3)
	Hughes & Funkhouser,			
	1998			
6c	Leavitt, 1994	Great Basin	1080-1129	Abundant soil moisture
7	Schimmelmann et al.	Sta Barbara Basin	212, 440, 603, 1029,	Floods
	2003		1418, 1605, 1840	
8*	Ely et al. 1993	U.S. southwest	1000-1200, 1400-1900	Numerous large floods

shorter term fluctuations (Ingram and DePaolo 1993; Ingram et al. 1996b,c) (Figure 5). Marsh cores also give evidence of vegetation change in response to increasing salinities during this period, with shorter-term variability (Goman and Wells 2000; Byrne, et al. 2001; Malamud-Roam and Ingram 2004). The first of the two major Mono Lake droughts appears in Estuary vegetation records as significant shifts towards dominance of tidal marsh vegetation assemblages by more salt-tolerant plants (Byrne et al. 2001, Malamud-Roam and Ingram

2004). The annual average salinity in Suisun Bay near Roe Island during that drought was more than 10 ppt, and Byrne et al. (2001) estimated peak salinities near Rush Ranch between 15 and 20 ppt. These values imply more than a 35% reduction of fresh water inflow compared to modern flows (corrected for diversion). Indications of at least two other periods of low inflow appear in the marsh records: one (from about 300 to 650 AD) prior to the first of the Mono Lake droughts and one afterwards (between about 1550 to 1650 AD; Malamud-Roam and Ingram 2004).

The paleoclimate archives from the study region also contain evidence of anomalously wet periods, including several following prolonged droughts. The submerged tree stumps in Mono Lake and Walker River are themselves evidence of rapid transitions to wetter conditions following prolonged droughts (Stine 1994). In some cases, the reversals to wetter and cooler conditions lasted several centuries. For example, following the second of the Mono Lake droughts, conditions became wetter in the watershed for several hundred years (from about 1400 to 1700 AD, coincident with a time that has been called the "Little Ice Age"; Bradley et al. 2003). This period of relatively cool and wet conditions is evidenced in bristlecone pines in the White Mountains (LaMarche 1973, 1974a, Hughes and Funkhouser 1998; Hughes and Graumlich 1996), in ancient shorelines of Mono Lake (Stine 1990, 1994), in tree-ring chronologies from central Sierra (Graumlich 1993), in floodplain sediments (Sullivan 1982) and other paleoflood deposits (USBR 2002), in Estuary and tidal marsh cores from the Bay and Delta, and in ocean cores that indicate cooler coastal waters then (Jones and Kennett 1999).

Coastal sediments from the Santa Barbara Basin document six mega-floods along the central California coast during the past 2,000 years (Schimmelmann et al. 2003). Schimmelmann et al. (2003) correlated these floods with large-scale climatic anomalies spanning the western hemisphere. Extremely wet episodes from paleoclimate records are summarized in Figure 5, with details and references listed in Table 2. As can be seen in this figure, even during long-term dry epochs, wet to extremely wet years still occurred. These wet episodes within dry epochs are often particularly well documented because such conditions favor erosion

and large sediment transports. Two of these large floods, which appear to coincide with the termination of the Mono Lake droughts, are seen in the Bay marsh sediment cores, around 1100 AD (Malamud-Roam 2002) and around 1400 AD (Goman and Wells 2000). These wet episodes in the Estuary also were times when the ancient trees growing on the Mono Lake bottom and elsewhere in the eastern Sierra were rapidly submerged (Stine 1994). Tree-ring width chronologies from the southern Sierra Nevada (Graumlich 1993) and from the Great Basin (Hughes and Graumlich 1996) also indicate wet periods around these times (1071 to 1090 AD and 1478 to 1527 AD). Stable isotopes of carbon (-13C) in tree rings from the White Mountains provide another line of evidence for very wet soils during the period from 1080 to 1129 AD (Leavitt 1994). Along the lowland Cosumnes River near its confluence with the Mokelumne, fine sediments are interlayered with coarser sediments, reflecting higher energy floods, and illustrate numerous episodes of extreme flooding and geomorphic change between about 1000 to 1800 AD (Atwater and Marchand 1980; Florsheim and Mount 2003).

Native Californian communities in the study region experienced intermittent, widespread, climatic and nonclimatic stresses during the past 2000 years, punctuated as they were by occasional extended droughts and very wet episodes. Some of these stresses were probably due to the large, interconnected human populations that had filled in the region by the beginning of the period, and some stresses probably were climatic in origin (Fagan 2003). Human populations varied widely in response to times of drought and plenty, regionally and, especially in more marginal settings, like some upland river basins. Around the Bay, native Californians appear to have developed more dispersed rounds of hunting, gathering, and acorn harvesting during this time, and although large populations may still have lived close to the Bay, their artifacts are nowhere near as evident on the landscape as are those from the earlier, climatically more benign times of the preceding 2,000 years (Fagan 2003). Thus the lean and highly variable climate of the past 2,000 years appears to have increased the land area necessary to support populations that were already in place, and, in some places, decreased the natural resources available reliably per inhabitant.

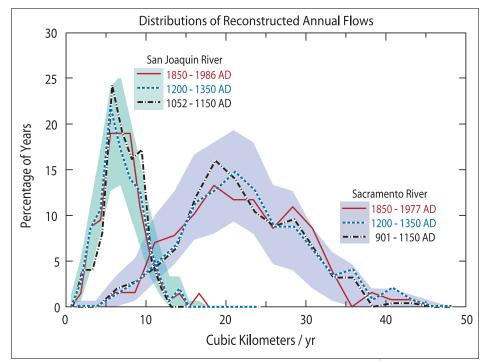


Figure 6. Frequency (probability) distributions estimated from reconstructed annual streamflows (km³/year) in the Sacramento and San Joaquin Rivers (Meko et al. 2001, 2002) for the historical period (1850 AD to end of reconstruction); and first (beginning of reconstructions to 1150 AD) and second medieval Mono Lake drought (1200-1350 AD). Shaded areas indicate the 95% confidence intervals on distributions obtained by similarly analyzing 10,000 random samples of 150 years from the reconstructions. The confidence intervals shown here test whether or not the differences between the various distributions fall beyond the range of fluctuations that might be encountered in random subsamples of the overall reconstructions.

Finally, a notably benign period, with comparatively little precipitation variability, from about A.D. 1850 – 1950, is described by many of the archives. In a 420-year reconstruction of Sacramento River flows based on tree rings, Earle (1993) found that the historical period (since 1850) was generally wetter than preceding periods, with four 10- to 15-year periods of above average flows. In the midst of these cycles of plenty, however, the longest lower-than-average flow period (34-yr) occurred during the historical period, centered on the decade of the 1930s. Based on tree rings from the giant sequoia groves on the western slopes of the Sierra Nevada, Hughes and Brown (1992) and Hughes

et al. (1996) described the twentieth century as having a frequency of short sharp droughts generally lower than the long-term mean for the last 2,000 years.

To put this "benign" modern era and the two medieval Mono Lake drought epochs into their proper contexts in the watershed, Figure 6 presents probability distributions of annual river flows that were estimated for selected periods within tree-ring reconstructions of annual stream flow in the Sacramento and San Joaquin Rivers during the past millennium, kindly provided by David Meko of the Laboratory for Tree-Ring Research at the University of Arizona (Meko et al. 2001, 2002). The distributions may be skewed by the tendency for reconstructed flows to be less variable and more normally distributed than historical and, presumably, actual flows from past

epochs. However, the general tendencies indicated by these estimated distributions probably describe qualitative differences between flows in the various periods. Overall, the distributions of reconstructed flows from each of the periods fall mostly within the range of 95% of random samples (of comparable lengths, ca. 150 years) that can be drawn from the overall records (shaded bands in Figure 6), indicating that the benign historical period and the medieval droughts were not completely different from the overall flow statistics of the past 1,000 years. Thus, each of these periods could well be a random run of good or bad luck within otherwise statistically homogeneous climate variations. Considered in more detail, the effects of the Mono Lake droughts (often referred to as medieval droughts) are more notable in the San Joaquin River reconstruction than in the Sacramento, with much greater than modern frequencies of moderately less (as much as 25%) than normal flows. Notably, extremely low flows were no more common during the medieval droughts (particularly the first drought) than during the modern era. Instead, the absence of very high flow years may have contributed more to the character of the medieval droughts. For example, extremely high San Joaquin River flows (more than 12 km3/yr) were much less

common during the earlier (ca. 900 – 1150 AD) Mono Lake drought than during either the 1200 – 1350 AD drought or the modern period. Modern San Joaquin River flows have included more frequent moderately-more-than-normal flows and more extremely high flows than did either of the medieval droughts or the overall range of distributions.

Comparison of the distributions of reconstructed Sacramento River flows from the Mono Lake drought periods and the modern era indicate that extremely low reconstructed flows were no more common during the Mono Lake drought periods than during the modern era. Moderately smaller-than-normal (by as much as 25%) flows were considerably more common during the first medieval drought than during the modern era, and, conversely, moderately greater-than-normal flows were notably more common during the modern period than during either of the droughts or than most of the random samples from the past 1,000 years (as indicated by the shaded bands). Thus the medieval droughts, as experienced within the Bay-Delta watershed, were a period of more frequent moderately dry years and less frequent (than modern) moderately wet years, but do not appear to include an unusual number of extremely dry years. The modern era has yielded more frequent moderately wet years and, in the San Joaquin River, a few notable extremely wet years. A related analysis of year-to-year differences in the reconstructed flows (not shown) indicates that year-to-year persistence of annual flows were not significantly different among the periods shown in Figure 6, except that extremely dry years were actually less likely to follow extremely dry years in the reconstructions of the two medieval droughts; instead they tended to be interrupted by near normal or even above normal flows.

Records and reports from the modern, mostly benign period have formed the basis for most of the design and engineering of systems to accommodate California's highly variable climate. Unfortunately, the climate observations from this instrumented period have provided us with a limited, somewhat optimistic perspective on the carrying capacities of California's landscapes and resources, including our water supply and flood control infrastructure (Dettinger and Cayan 2003). Our primary, if sadly incomplete, basis for understanding and envisioning the climate processes

that led to these extended paleoclimate fluctuations are the long- and short-term fluctuations found in instrumental records of global climate during the twentieth century, which for California have had origins mostly in the climate of the Pacific Ocean basin. The probability distributions indicated by Fig. 6 represent more complete indications of the possible natural variations of California's climate, and are at once a matter of some concern (what if, for example, we revisit a century or mode of climate variations like those during the medieval droughts?) and a basis for some optimism (as devastating as the medieval droughts were in the eastern Sierra, they represent mostly changes in the frequency of moderately dry rather than of extremely dry years in the Bay-Delta's watershed).

Regional Links to Global Climate

The San Francisco Bay Estuary is closely tied to the climate of the coastal ocean through daily tides and gradual sea level rise, salinity, water temperature and chemistry, and sediments (Cayan and Peterson 1993), especially in the westernmost parts of the Estuary. However, in most of the Estuary, the most direct response to climate is through the annual variations in freshwater inflows from the watershed. Through these watershed effects, important indirect climatic linkages between the Estuary and coastal ocean exist because the coastal ocean and watershed generally respond to the same large-scale atmospheric circulations (Cayan and Peterson 1993). Temperature and current changes and variations in the coastal ocean frequently coincide with periods of drought and plenty in the Estuary and its watershed in paleoclimate archives (e.g., Roark et al 2003, Barron et al. 2003). Similarly, in the instrumental records of the past century, important, global-scale climatic events have been observed to influence both the coastal ocean and Estuary-watershed systems (e.g., Peterson et al. 1995). These regional to global influences can be addressed on three time scales: subdecadal, corresponding roughly to time scales less than 10 years; decadal to multidecadal; and centennialto multicentennial-scale.

Subdecadal climate variability in the region is dominated by the ENSO phenomenon of the tropical Pacific (Cayan and Webb 1992). The influence of this phe-

nomenon has been recorded in many paleoclimate archives around the world (e.g., Mann et al. 2000; Stahle et al. 1998; Cobb et al. 2001; Evans et al. 2001), although the precise linkages that bind ENSO fluctuations to the proxies are incompletely understood and vary in robustness. The climatic teleconnections and mechanisms linking the ocean-atmosphere interactions of the tropical Pacific Ocean to California during ENSO events have been described in historical and instrumental climate records (Cayan, et al. 1999; Dettinger, et al. 1998; Dettinger et al. 2001). ENSO reflects irregular oscillations of the tropical Pacific climate that have, as one extreme, warmer-than-average tropical-ocean, "El Niño" states and, as the other extreme, cooler-than-average tropical, "La Niña" states. During El Niño winters, barometric pressures within the Aleutian Low atmospheric-pressure center are generally lower than normal, and winter storms are preferentially steered towards southern California and the Southwest (Cayan and Webb 1992). Thus, El Niño winters are often unusually wet in southern California, an effect amplified and expressed by increased streamflows (Cayan et al. 1999) and sediment transports (Inman and Jenkins 1999; Mertes and Warrick 2001). During La Niña winters, pressures in the Aleutian Low are not as low and winter storms are steered more towards the Pacific Northwest and northern California (e.g., Johnstone 2004). Precisely where storms pass through California varies from storm to storm, and from year to year. On average, though, the Estuary itself is located near the point where either El Niño or La Niña conditions can bring rain or drought. Locally, the influences of El Niño and La Niña conditions can even vary from river basin to river basin (Andrews et al. 2004). Thus, the precise outcome in the Bay of any given El Niño is highly uncertain and unpredictable, and much of the ENSO signal found in the paleoclimate archives arises directly or indirectly from its influences in the northern and southern parts of the watershed, where the ENSO influences are somewhat more reliable. Along with these hydroclimatic connections, El Niño episodes bring warm ocean water to coastal California, both by changing wind patterns and attendant coastal upwelling patterns and by some northward propagation of oceanic currents and deep-seated waves (Enfield and Allen 1980). Indeed, California (and much of the West) is generally

warmer during El Niño episodes and cooler during La Niñas (Dettinger et al. 2001), and thus coastal ocean and watershed conditions are linked at these subdecadal scales by, and through, their responses to ENSO events (which are only the most celebrated and predictable of a wide range of large-scale climate events that buffet California and its coastal waters from year to year).

The multidecadal variability of Pacific climate and, less directly, of California's temperature and precipitation, have been described in terms of the PDO (Mantua et al. 1997), the dominant multidecadal mode of North Pacific sea surface temperatures. The PDO is largely (and perhaps even entirely) a reflection of the irregularity of the higher-frequency ENSO episodes as they vary from decade to decade (e.g., Newman et al. 2003). El Niños and La Niñas occur irregularly through time, with no reliable sequences, other than very approximate return intervals on the order of two to five years (Ghil et al. 2002). Their appearances are so irregular that some decades are much more El Niño-rich (with more frequent and stronger El Niños) and others are more La Niña-rich. These multi-decadal swings in the ENSO forcings contribute to the notably multidecadal character of California's precipitation, with extended drought or "drought-y" periods separated by extended wetter intervals. Granger (1979), for example, noted a roughly 15-year cycle in California seasonal precipitation variability during the twentieth century. PDO is mostly associated with climatic fluctuations on the order of 25-35 years long (Mantua et al. 1997), but with elements apparently ranging to as long as 70 years (e.g., Minobe 1997).

PDO fluctuations contribute as much variability to California's climate as does ENSO (e.g., Dettinger et al. 2001; Benson et al. 2003), preferentially steering winter storms northward or southward, and yielding warmer or cooler coastal and inland temperatures, depending on PDO status much as does ENSO, but on much slower time scales. Several reconstructions of paleoclimate variations, from beyond the Estuary and watershed, have attempted to chronicle PDO variations during (Hereford et al. 2003) or before the instrumented period (Biondi et al. 1999, 2001; Gedalof and Mantua 2002; D'Arrigo et al. 2001; Gedalof and Smith 2001) using a variety of tree-ring chronologies from

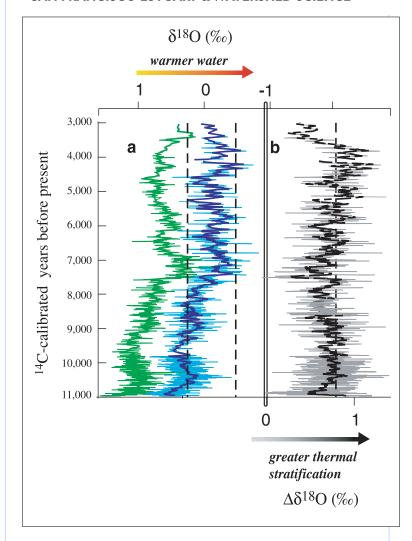


Figure 7. Oxygen isotopes from central Santa Barbara Basin (AII-125 JPC-76) showing A) δ^{18} O values of foraminifera, including benthic N. *pachyderma* (green) and *planktic G. bulloides* (blue) and B) δ^{18} O values derived from the difference between the benthic and planktonic foraminifera; 50-yr averages (heavy lines) accentuate multi-decadal to centennial variability (Friddell et al. 2003).

western North America, along with—in some studies—tropical corals and other paleoclimatic resources. These reconstructions describe multidecadal climate fluctuations (and hiatuses of multidecadal variability; e.g., Dettinger et al. 1998) that might plausibly explain some of the multidecadal character of the Estuary and watershed's past climates described above. Recent work in progress (MacDonald 2004) adds lake records

from the central Sierra Nevada to tree ring archives to expand the previous more regional reconstructions of Pacific climates and to focus it more precisely on California. Preliminary results indicate 60-year PDO-like periodicities that have varied significantly during the past 1,000 years. Recent efforts to quantify relations between western drought (McCabe et al. 2004) and paleodrought (Gray et al. 2003) patterns and the slow evolutions of the North Atlantic climate have not yet extracted clear linkages to California, but may ultimately provide another climate mechanism for explaining multidecadal paleoclimate fluctuations of the Estuary and watershed.

In coastal California, variations in the δ^{18} O isotopic compositions of benthic (bottom) and planktic (surface) foraminifera contained in sediment archives from Santa Barbara Basin, may provide records of Holocene PDO fluctuations (Friddell et al. 2003). Figure 7 uses differences ($\Delta\delta^{18}$ 0) between the isotopic compositions of the benthic and planktic foraminifera as a measure of PDO status (warm versus cold coastal water). The benthic-planktic differences indicate that coastal waters during the warm middle Holocene period (especially around 5,200 to 3,600 years ago) were warm, so that PDO may have been in a warm phase, with more intense El Niños. After about 3,600 years ago, coastal temperatures cooled rapidly, with an associated weakening of interannual variations believed to be associated with ENSO (Friddell, et al. 2003). Very long-term excursions in the Pacific climate forces affecting California are thus a natural part of its climate. Due to anomalously low sedimentation rates in the top part of the marine core, their isotope record does not cover the most recent millennia, but instead ends 3,000 years before present.

The persistence and extreme severity of some of the century-long and multi-century paleoclimate episodes during the past 2,000 years are beyond the range of climate variations witnessed in the instrumental period. The past two millennia have included droughts of unexpected severity and duration and floods larger than any that we have directly experienced. During this time, solar-insolation (Figure 4) and other natural climate forcings (like volcanoes) on the climate system were not so different from today (Bradley 2003). Thus there is every reason to believe that ENSO and PDO

played much their "usual" roles during that period. Neither of these oscillations—as we understand them from the historical period—seems adequate to explain the megadroughts and megafloods of the "recent" past, if only because (in our experience) both are fundamentally modes of variation of the Pacific climate system and not static conditions. Thus we will need to develop a combination of increasing confidence in what the paleoclimate archives are telling us about the past climates and more explanatory options (perhaps to be obtained by more analyses of droughts and floods in very long control runs of modern coupled ocean-atmosphere climate models), if we are to understand the reasons and harbingers of megadroughts and extended wet epochs (pluvials) in California.

Nineteenth and Twentieth Century Influences

Capping many of these paleoclimatic archives are evidences of the rapid changes imposed on the Bay-Delta and watershed during the modern period of European-American development of the state. During the past two centuries, our society has substantially modified the landscape of the Bay-Delta and its watershed. Most of the paleoclimate archives discussed so far describe climate variations and landscape responses that occurred prior to these modifications. However, many of the records also reveal significant ecological changes during the last two centuries, reflecting the major effects of European-American activities on the Bay-Delta and watershed systems. These changes were not always recorded well in documentary sources, as some of the changes spanned generations (e.g., shifting plant assemblages on the marsh surfaces towards increasingly salt tolerant species), and all were embedded in considerable human tumult and natural variability. Because they are objective and present even when documents fail, California's paleoarchives can provide crucial information about processes in the modern era.

One important aspect of the Bay-Delta and watershed system that recent landscape modifications have impacted is its sediment budgets. Prior to large-scale modifications of the Estuary-watershed landscape during European-American settlement, geomorphic processes in the lowland portion of the Sacramento and San Joaquin River system were dominated by abrupt channel changes (avulsion), progressive chan-

nel migration, erosion, and sedimentation, mostly during floods of various magnitudes. These dynamic processes governed long-term sediment loads and deposition rates, supported habitat heterogeneity and biodiversity in the Central Valley's riparian systems, and have, during the late Holocene, varied widely in response to climatically-driven events and episodes. Since the time of the Gold Rush, the natural sediment budgets of the Estuary and watershed have been virtually overwritten by many different actions. Hydraulic mining for gold between 1853 and 1884 (Gilbert 1917; James 1991, 1993; Mount 1995) dramatically changed watershed landscapes and released vast volumes of sediment into the region's rivers. Dams, levees, channelization, water diversions, filling and diking of wetlands, clearing and agricultural domination of floodplains, and Delta islands have since been imposed upon the landscape and on the continuing impacts of hydraulic mining (Gilbert 1917; SFEP 1992; Mount and Twiss, 2005). The sediment released by some of these changes, as well as the sediment deficits created by others, have rippled through the watershed and into the Estuary, and are evidenced in Bay and marsh sediments (Jaffe et al 1998; Cappiella et al. 1999) and in stratigraphic sequences beneath the lowland floodplains (Florsheim and Mount 2003). The Gold Rush sediment "pulse" (and subsequent anthropogenically accelerated sediment source) was eventually transported through the Delta to the Bay, where net sediment accretion dominated the geomorphology of the Bay, particularly in San Pablo Bay and Suisun Bay, well into the twentieth century (Jaffe et al. 1998; Cappiella et al. 1999). This influx of sediment is recorded in sedimentary deposits throughout the system and created new areas of tidal marsh during the past century (SFEP 1992; Malamud-Roam 2002).

In addition to altering sediment transport through the system, engineered structures in the region's rivers and floodplains have also changed the character of floods and geomorphic processes. Under natural conditions, most (lowland) rivers followed multiple-channel and flood-basin pathways; human engineering has restricted most river segments to flow instead in single channels isolated by levees from increasingly developed floodplains into flood-bypass channels. Extensive levees and multiple dams currently regulate flow on most

large Sierran and Coast Range rivers, so that flows in the Sacramento and San Joaquin Rivers and their tributaries are now under human control at most times and places. In particular, the timing of flows has been modified by emplacement of large reservoirs so that waters are retained during the wet winter months, stored in reservoirs, and released and diverted during the drier summer and fall months (Knowles 2002). Most large and small flood peaks are ameliorated in the process. However, historically, existing dams and levees have not been able to control floods and geomorphic processes as completely as society might intend, during anything but small to moderate events. For example, the combination of aging levees with significant sediment-transport changes that raised lowland river channels relative to surrounding floodplain elevations following hydraulic mining activities, or incised channels and increased bank heights following upstream dam construction and aggregate extraction have made some reaches more vulnerable to flood damages. As a consequence, levee breaches along lowland reaches of the Sacramento-San Joaquin Rivers system have not declined despite the flood control infrastructure (Florsheim and Dettinger 2004; 2005). Moreover, Knowles (2002) showed that the largest floods and droughts still are strongly reflected (on longer time scales) in flows and flooding in the upland rivers and in flows and salinities in the Estuary, despite best efforts to control these climatically driven fluctuations. At the same time, along with the flood controls, reclamation of Delta islands has been followed by the aging of their bounding levees and subsidence of their interior lands, progressively destabilizing the Delta landscapes (Mount and Twiss 2005). Thus along with degradation of ecological systems (Josselyn 1983), recent human activities have impacted sediment supply and degraded the region's structural stability (in the face of flooding).

Finally, vegetation records from Bay tidal marshes from the past century indicate increases in salt tolerant plant species (Byrne et al. 2001; Malamud-Roam and Ingram 2004; May 1999). In many cases, these historic changes in marsh vegetation were abrupt and coincided with the mid-twentieth century completion of major reclamation projects in the Central Valley (Shasta Dam, Friant Dam, and the Delta-Mendota and

Friant-Kern canals). Diversions of water from the Delta for agriculture and urban use in the southern part of the state have further reduced the overall amount of freshwater flowing through the Delta (SFEP 1992). The diversions have contributed to declines of some estuarine ecosystems, and—for our purposes here—may also be making current and restored ecosystems of the Estuary and watershed even more sensitive to climate variability and change than under prehistoric conditions.

SUMMARY

Paleoclimate records from the San Francisco Bay-Delta Estuary and watershed describe a wider range of climatic conditions than has been witnessed in twentieth century instrumental climate records. In general, paleoclimate records from both the Estuary and watershed suggest that the period from about 4000 to 2000 yr B.P. was relatively wet and cool, compared to both the preceding millennia and modern times. Thereafter, California became generally drier, albeit with both extended droughts and extremely wet events appearing within the drier conditions. A particularly dry period in California occurred during medieval times (roughly 900 - 1100 AD), leaving traces in sedimentary records, tree rings, and archeological remnants from the Great Basin to the Bay. This extreme drought period coincided with anomalously warm coastalocean temperatures off Santa Barbara (Barron et al. 2003; Friddell et al. 2003; Roark et al. 2003) in an area where the ocean temperatures are generally linked to global climate processes like ENSO and PDO. In contrast, the Little Ice Age (roughly 1400 – 1800 AD) appears to have been a wetter period in California, with notably cooler coastal ocean temperatures (Roark et al. 2003).

By and large, the climate of the twentieth century has been just more of the irregular, chaotic fluctuations of climate recorded in the paleoclimate archives during the past two millennia, except that it has been a notably stable subset of those fluctuations. The character of California's recent climate is just an indication that modern Californians have been uncommonly fortunate during our tenure in the state. No aspect of the climate system, as we currently understand it, precludes

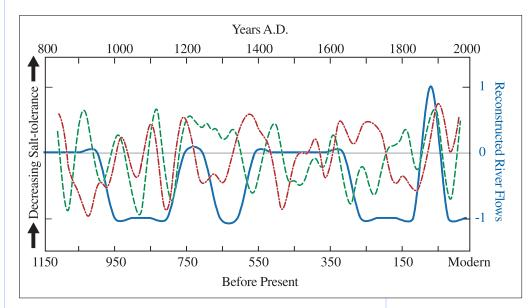


Figure 8. Relative dominance of salt-tolerant plants in the Bay-Estuary tidal marshes over time as a measure of vegetation response to changes in freshwater inflow (values are relative index with -1 reflecting greater dominance of salt tolerant plants, or decreased inflow). These data are superimposed on smoothed tree ring-based reconstructions of the San Joaquin (red line) and Sacramento (green) rivers (river reconstruction source: Meko et al. 2002).

a return to the more common erratic and less-thanbenign climates of recent millennia. Rather than being lulled into a false sense of confidence by the capacity of our civil structures to weather "normal" twentieth century climate variations, the paleoclimate observations underscore the importance of developing methods for incorporating long-term paleoclimate records into planning and policy decisions. Although the paleoclimate record does not allow us to predict when the next major drought or deluge may occur, it informs us that major climate extremes beyond those experienced in the past 100 years have occurred all too often during California's prehistory. We therefore must assume that they can, and eventually will, occur again, so that the probabilities and responses to such events need to be explored with whatever tools are at our disposal.

Paleoclimatic records inform us not only of the probabilities of these extreme events; when synthesized regionally, the records provide us with the opportunity to understand the vulnerabilities of various parts of

the Bay-Delta-watershed system. For example, multi-decadal to centennial variations in the occurrence of salt-tolerant plants in the Bay tidal marshes (e.g., Malamud-Roam and Ingram 2004, Byrne et al. 2001, Goman and Wells 2000, May 1999) are compared to smoothed reconstructions of flows in the Sacramento and San Joaquin Rivers in Figure 8. Some swings (e.g., around 1200 and 1850 AD) towards less dominantly salt-tolerant tidal marsh plants coincide with wetter reconstructed river conditions. Other developments in the time series are not as

well synchronized. Quite likely, the tidal marsh vegetation responses to runoff variations depend on more than just changes in annual runoff from the watershed as a whole. Rather, the plants probably respond to "details" not yet captured by the runoff reconstructions, like when, during their life-cycles, freshwaterinflow changes occurred and thus the subannual and subregional patterns of the climate shifts. The linkages between estuarine responses and watershed changes, now and in the future, are likely to be just as subtle. Therefore the more we can evaluate, understand and explain the agreements and disagreements between estuarine and watershed prehistories in figures like Figure 8, the more we will be able to predict long-term estuarine responses to future climate, landscape, and runoff changes. Thus, research aimed at a more complete integration and intercomparison of paleoclimate archives spanning the length of the Estuary-watershed system should be a high priority. If paleoarchives in the uplands of the watershed tell us of major and extended droughts during medieval times, then a pressing question must be: What were the effects of such droughts in the Bay and Delta? If paleoarchives tell us of saltier and thus presumably drier conditions in the Bay during some epoch, then a pressing question must be: how dry were the uplands to evoke such a response?

An important early step towards accomplishing this will be to accelerate efforts to develop paleoclimate

archives in the Estuary proper. Table 1 provides details of all the paleoclimate archives collected from the Estuary proper to date: a total of 6 sediment cores from sites in the Bay and 12 from the surrounding tidal marshes. This list is tiny compared to the richer paleoclimatic stores that have been collected from the watershed (e.g., Figure 1), and that disparity will need to be addressed if past estuarine-watershed connections are to be reliably documented. Even within the short list of estuarine paleorecords, disparities need to be addressed. This call for accelerated efforts in the Estuary should not be interpreted as suggesting that there is not a large body of important research that remains to be done in the watershed; however, the number and temporal precision of paleorecords from the Estuary lag so far behind those of the watershed that a new emphasis in the Estuary is needed to augment the many ongoing and future studies in the watershed in order to meet the information needs of local and regional planning agencies. Furthermore, the vast majority of the estuarine cores have been taken from the northern reaches of the Estuary, and efforts are needed to collect and analyze bay and marsh sediment samples from all the sub-basins of the Estuary. With the resulting broader estuarine coverage, climatic responses from more parts of the Estuary will be documented and differences in climatic vulnerability around the Estuary will become clearer.

Studies in the Estuary must also develop higher resolution paleorecords with more accurate chronologies, particularly for the past several hundred years. Improved age-resolution will allow better analysis of natural conditions just prior to, and during, the period of European occupation. These centuries were times of great change, but also are the periods most commonly documented by the high-resolution, high-quality treering chronologies from around most of the watershed. An important opportunity for improving the resolution and accuracy of dating of the estuarine sediments will be application of lead-isotope (210Pb) dating methods to sediments from approximately the past 100 years. Where various plant species were introduced by Europeans, pollen identification can add another 30 to 50 years to the length of time when estuarine cores can be accurately dated. On longer time scales, an important step towards better chronological controls would be a concerted effort to improve the databases and statistical relations that describe past fluctuations of ¹⁴C in the atmosphere and coastal ocean of the Bay-Delta and watershed region. The more accurate the available models of local ¹⁴C ages are, the more confident and accurate will be comparisons among paleoarchives around the Bay-Deltawatershed system.

The effects of subdecadal to decadal climate fluctuations (e.g., ENSO and PDO) on the San Francisco Bay system should continue to be explored in the paleoarchives. The Bay-Delta watershed spans almost 7° of latitude along the west coast of North America. Precipitation varies significantly over these latitudes, in response to important global-scale climate processes. Extending the work that others have started on spatial reconstructions of precipitation in California on interannual to multidecadal time scales will improve our understanding of the effects of ENSO and PDO, and may provide the firmest basis for characterizing the centennial precipitation changes illustrated by the longer paleoclimate archives. For example, a 400-year spatial reconstruction of precipitation in California from the latitude of San Francisco Bay south to the Mexican border (Haston and Michaelsen 1997) found precipitation anomalies, including wetter and drier than the mean, to be more common at the latitude of the Bay and Delta than farther south during the period 1560 - 1760 AD, possibly the result of stronger meridional flow in the atmosphere during that period than in more recent times. This was also a period with less multidecadal precipitation variability along the West Coast as a whole (Dettinger et al 1998). Similar studies specifically addressing the variations within the San Francisco Bay watershed could help to focus scientific progress on the spatial scales of most interest to managers of California water and land resources.

More research is also needed to better characterize spatial differences of climate within the watershed and how those differences affect the Estuary. It is clear that short-term climate variations over the northern part of the watershed, the Sacramento River drainage, differ from climate variations over the San Joaquin River drainage to the south. For example, Meko et al.

(2004) presents tree-ring reconstructions of annual flows in the Sacramento and the San Joaquin Rivers that show considerable year-to-year asynchronies between the flows from the two rivers during the past 1,000 years in a context of substantial synchronization at multidecadal time scales. The Bay and Delta (and, indeed, the statewide water systems) respond to the flows from both halves of the Central Valley, and thus the longer-term histories of synchronous-asynchronous fluctuations of flows from the two halves need to be better documented and explored.

Finally, one of the primary limitations on the use of paleoclimatic archives in engineering and planning is the lack of clear, quantitative links between the paleoclimatic indicators and the (usually) larger scale discharges, transports, and conditions that must be managed or accommodated. A spatially extensive and linked set of process models is needed that can simulate paleochanges of salinity, sediment texture, erosion, sediment transports, sediment deposition, and soil moisture in response to the best paleoclimatic archives of precipitation, stream flows, temperatures, water qualities, ecosystem changes, and geomorphic changes in the watershed. Such models could support more detailed quantification and interpretation of the climate and runoff variations that resulted in measured changes in the paleoclimatic archives than is possible now. Such models could be linked from the watersheds (where climate signals usually "enter" the system) to the Bay and Delta. A modeling effort of this scope and scale would expand (and test) our understanding of how long-term climate variations propagate through the estuarine and watershed systems to the region's rivers, landforms, marshes, and ecosystems, at a time when long-term trends in climate are rapidly approaching. Such models would also provide a basis for evaluating the effectiveness of today's infrastructures and decisions in the face of the more complete depiction of California's climate that is offered by the region's paleoclimate archives.

ACKNOWLEDGMENTS

We would like to acknowledge support from the CALFED Science program and from the U.S. Geological Survey through Cooperative Agreements 03WRAG0003 and 03WRAG0005. We also extend thanks to several people

for their help with this manuscript, including Jeanne DiLeo at the U.S. Geological Survey for her help with all the figures and tables; K. Roam, K. Malamud-Roam, M. Goman, B. Roark, P. Schweikhardt, R. Byrne, B. Watson, L. Smith and J. Collins for discussions, and two anonymous reviewers for comments that improved the manuscript.

REFERENCES

Anderson R. 1990. Holocene forest development and paleoclimates within the Central Sierra Nevada, California. Journal of Ecology 78:470–489.

Anderson RS, Smith SJ. 1994. Paleoclimatic interpretations of meadow sediment and pollen stratigraphies from California. Geology 22:723-726.

Andrews ED, Antweiler RC, Neiman PJ, Ralph, FM. 2004. Influence of ENSO on flood frequency along the California coast. Journal of Climate 17:337-348.

Atwater BF. 1979. Ancient processes at the site of southern San Francisco Bay: Movement of the Crust and Changes in Sea Level. In: Conomos TJ, Leviton AE, Berson M, editors. San Francisco Bay: The Urbanized Estuary. San Francisco (CA): Pacific Division, AAAS. p 31-45.

Atwater BF, Marchand DE. 1980. Preliminary maps showing late Cenozoic deposits of the Bruceville, Elk Grove, Florin, and Galt 8.7-minute quadrangles, Sacramento and San Joaquin counties, CA. U.S. Geological Survey OFR 80-849, 11 p.

Barron JA, Heusser L, Herbert T, Lyle M. 2003, Highresolution climatic evolution of coastal northern California during the past 16,000 years. Paleoceanography 18:1020-1039.

Benson L, Kashgarian M, Rye R, Lund S, Paillet F, Smoot J, Kester C, Mensing S, Meko D, Lindstrom S. 2002. Holocene multidecadal and multicentennial droughts affecting northern California and Nevada. Quaternary Science Reviews 21:659-682.

Benson L, Linsley BK, Smoot J, Mensing S, Lund S, Stine S, Sarna-Wojcicki A. 2003. Influence of the Pacific Decadal Oscillation (PDO) on the climate of the Sierra Nevada, California and Nevada. Quaternary Research 59:151-159.

Biondi F, Gershunov A, Cayan DR. 2001. North Pacific decadal climate variability since AD 1661. Journal of Climate 14: 5-10.

Biondi F, Cayan DR, Berger WH. 1999. Decadal-scale changes in southern California tree-ring records. In: Karl TR, editor. Proceedings, 10th Symposium on Global Change Studies. Boston (MA): American Meteorological Society.

Bradley RS. 2003. Climatic forcing during the Holocene. In: Mackay A, Battarbee R, Birks HJB, Oldfield F, editors. Global change in the Holocene. London (UK): Arnold. 1019.

Bradley RS, Hughes MK, Diaz HF. 2003. Climate in medieval time. Science 302:404-405, doi:10.1126/science.1090372.

Brown KJ, Pasternack GB. 2004. The geomorphic dynamics and environmental history of an upper deltaic floodplain tract in the Sacramento-San Joaquin Delta, CA., USA. ESP&L 29:1235-1258.

Brunelle A, Anderson RS. 2003. Sedimentary charcoal as an indicator of late-Holocene drought in the Sierra Nevada, California, and its relevance to the future. The Holocene 13:21-28.

Byrne R, Ingram BL, Starratt S, Malamud-Roam F, Collins JN, Conrad ME. 2001. Carbon-isotope, diatom and pollen evidence for late Holocene salinity change in a brackish marsh in the San Francisco Estuary. Quaternary Research 55:66-76.

[CALFED] California Bay-Delta Program. 2001. Annual Report 2001. Sacramento (CA): California Bay-Delta Program. 78 p.

Cappiella K, Malzone CM, Smith RE, Jaffe B. 1999. Historical bathymetric change in Suisun Bay: 1867-1990. Menlo Park (CA): U.S. Geological Survey OFR-99-563.

Cayan DR, Kammerdiener S, Dettinger MD, Caprio JM, Peterson DH. 2001. Changes in the onset of spring in the western United States. Bulletin American Meteorological Society 82:399-415.

Cayan DR, Peterson DH. 1993. Spring climate and salinity in the San Francisco Bay estuary. Water Resources Research 29:293-303.

Cayan DR, Redmond KT, Riddle LG. 1999. ENSO and hydrologic extremes in the western United States. Journal of Climate 12:2881-2893.

Cayan DR, Webb RH. 1992. El Niño/Southern Oscillation and streamflow in the western United States In: Diaz HF, Markgraf V, editors. El Niño: historical and paleoclimatic aspects of the Southern Oscillation. Cambridge University Press. p 29-68.

Cobb KM, Charles CD, Hunter DE. 2001. A central tropical Pacific coral demonstrates Pacific, Indian and Atlantic decadal climate connections. Geophysical Research Letters 28:2209-2212.

D'Arrigo R, Vilallba R, Wiles G. 2001. Tree-ring estimates of Pacific decadal climate variability. Climate Dynamics 18:219-24.

Davis OK. 1992. Rapid climatic change in coastal southern California inferred from pollen analysis of San Joaquin Marsh. Quaternary Research 37:89-100.

Dettinger MD. 2005. From climate-change spaghetti to climate-change distributions for 21st Century California. San Francisco Estuary and Watershed Science, 3, 1, article 3.

Dettinger MD, Cayan DR. 1995. Large-scale atmospheric forcing of recent trends toward early snowmelt in California. Journal of Climate 8:606-623.

Dettinger MD, Cayan DR. 2003. Interseasonal covariability of Sierra Nevada streamflow and San Francisco Bay salinity. Journal of Hydrology 277:164-181, doi:10.1016/S0022-1694(03)00078-7.

Dettinger MD, Cayan DR, Diaz HF, Meko DM. 1998. North-south precipitation patterns in western North America on interannual-to-decadal time scales. Journal of Climate 11: 3095-111.

Dettinger MD, Battisti DS, Garreaud RD, McCabe GJ, Bitz CM. 2001. Interhemispheric effects of interannual and decadal ENSO-like climate variations on the Americas. In: Markgraf V, editor. Interhemispheric climate linkages: present and past climates in the Americas and their societal effects. Academic Press. p 1-16.

[DWR] California Department of Water Resources. 1993. Sacramento-San Joaquin Delta Atlas. Sacramento (CA): The Resources Agency. 121 p.

Earle CJ. 1993. Asynchronous droughts in California streamflow as reconstructed from tree rings. Quaternary Research 39:290-299.

Edlund EG. 1991. Reconstruction of late Quaternary vegetation and climate at Lake Moran, central Sierra Nevada, California [MA Thesis]. Available from Geography Department, University of California, Berkeley.

Edlund EG. 1996. Late Quaternary environmental history of montane forests of the Sierra Nevada, California [Ph.D. dissertation]. Available from Geography Department, University of California, Berkeley.

Edlund EG, Byrne AR. 1991. Climate, fire and late Quaternary vegetation change in the Central Sierra Nevada. In: Nodvin SC, Waldrop TA, editor. Fire and the Environment: Ecological and Cultural Perspectives. U.S.D.A. Forest Service General Technical Report SE-69. p. 390-396.

Ely LL, Enzel Y, Baker VR, Cayan DR. 1993. A 5000-year record of extreme floods and climate change in the southwestern United States. Science 262:410-412.

Enfield DB, Allen JS. 1980. On the structure and dynamics of monthly sea level anomalies along the Pacific coast of North and South America. Journal of Physical Oceanography 17:553-564.

Enzel Y, Cayan DR, Anderson RY, Wells SG. 1989. Atmospheric circulation during Holocene lake stands in the Mojave Desert: evidence of regional climate change. Nature 341:44-47.

Enzel Y, Wells SG. 1997. Extracting Holocene paleohydrology and paleoclimatology from modern records of extreme events: an example from southern California. Geomorphology 11:203-226.

Evans MN, Cane MA, Schrag DA, Kaplan A, Linsley BK, Villalba R, Wellington GA. 2001. Support for tropically-driven Pacific decadal variability based on pale-oproxy evidence. Geophysical Research Letters 28:3689-3692.

Fagan BM. 2003. Before California—An archeologist looks at our earliest inhabitants. Rowman & Littlefield. 400 p.

Fairbanks RG. 1989. A 17,000-year glacio-eustatic sea level record: influence of glacial melting rates on the Younger Dryas event and deep-ocean circulation. Nature 342:637-642.

Feng, X and Epstein, S., 1994. Climatic Implications of an 8000-Year Hydrogen Isotope Time Series from Bristlecone Pine Trees. In Science, V. 265, 1079-1081

Field DB, Baumgartner TR. 2000. A 900 year stable isotope record of interdecadal and centennial change from the California Current. Paleoceanography 15:695-708.

Florsheim JL, Dettinger MD. 2004. Influence of anthropogenic alterations on geomorphic response to climate variation and change in San Francisco Bay, Delta, and Watershed. EOS Trans. AGU, 85(47), Fall Meet. Suppl., Abstract H51A-1108.

Florsheim, JL, Dettinger, MD. 2005. Influence of 19th and 20th century landscape Modifications on Likely Geomorphic Responses to Climate Change in San Francisco Bay-Delta and Watershed. Watershed Management Council Networker, Spring 2005 pp13-16. http://www.watershed.org/wmc/index.php?module=PostWrap&tpage=/pdf/Spring2005.pdf

Florsheim JL, Mount JF. 2003. Changes in lowland floodplain sedimentation processes: pre-disturbance to post-rehabilitation, Cosumnes River, California. Geomorphology 56:305-323.

Friddell JE, Thunell RC, T.P. Guilderson TP, Kashgarian M. 2003. Increased northeast Pacific climatic variability during the warm middle Holocene. Geophysical Research Letters 30:14-1-14-4.

Gedalof Z, Mantua N. 2002. A multi-century perspective of variability in the Pacific Decadal Oscillation: new insights from tree rings and coral. Geophysical Research Letters 29:57-1-57-4.

Gedalof Z, Smith DJ. 2001. Interdecadal climate variability and regime-scale shifts in Pacific North America. Geophysical Research Letters 28:1515-1518.

Ghil M, Allen MR, Dettinger MD. Ide K, Kondrashov D, Mann ME, Robertson AW, Saunders A, Tian Y, Varadi F, Yiou P. 2002. Advanced spectral methods for climatic time series. Reviews of Geophysics 40:1-41, doi:10.1029/2000RG000092.

Gilbert GK. 1917. Hydraulic mining in the Sierra Nevada. Menlo Park (CA): U.S. Geological Survey PP-105.

Goman M. 1996. A history of Holocene environmental change in the San Francisco estuary [Ph.D. dissertation]. Available from Department of Geography, University of California, Berkeley.

Goman M, Wells E. 2000. Trends in river flow affecting the northeastern reach of the San Francisco Bay estuary over the past 7000 years. Quaternary Research 54:206-217.

Granger OE. 1979. Increasing variability in California precipitation. Annals of the Association of American Geographers 69:533-543.

Graumlich LE. 1993. A 1000-year record of temperature and precipitation in the Sierra Nevada. Quaternary Research 39:249-255.

Gray ST, Betancourt JL, Fastie CL, Jackson ST. 2003. Patterns and sources of multidecadal oscillation and its relation to rainfall and river flows in the continental US: Geophysical Review Letters 30:49-1-49-4, doi: 10.1029/2002GL016154.

Haston L, Michaelson J. 1994. Long-term coastal California precipitation variability and relationships to El Niño-Southern Oscillation. Journal of Climate 7:373-1387.

Haston L, Michaelsen J. 1997. Spatial and temporal variability of southern California precipitation over the last 400 yr and relationships to atmospheric circulation patterns. Journal of Climate 10:1836-1852.

Hayhoe K, Cayan D, Field C, Frumhoff P, Maurer E, Miller N, Moser S, Schneider S, Cahill K, Cleland E, Dale L, Drapek R, Hanneman RM, Kalkstein L, Lenihan L, Lunch C, Neilson R, Sheridan S, Verville J. 2004. Emissions pathways, climate change, and impacts on California. Proceedings, National Academy of Sciences 101:12422-12427.

Hereford R, Webb RH, Graham S. 2003. Precipitation history of the Colorado Plateau region, 1900-2000. U.S. Geological Survey FS-119-02.

Hughes MK. 2002. Dendrochronology in climatology – the state of the art. Dendrochronologia 20:95-116.

Hughes MK, Brown PM. 1992. Drought frequency in central California since 101 B.C. recorded in giant sequoia tree rings. Climate Dynamics 6:161-197.

Hughes MK, Funkhouser G. 1998. Extremes of moisture availability reconstructed from tree rings for recent millennia in the Great Basin of Western North America. In: Benniston M, Innes JL, editors. The Impacts of Climate Variability on Forests. Springer-Verlag (Berlin): Lecture notes in Earth Science 74.

Hughes MK, Funkhouser G. 2003. Frequency-dependent climate signal in upper and lower forest border trees in the mountains of the Great Basin. Climatic Change 59:233-44.

Hughes MK, Graumlich LJ. 1996. Multimillennial dendroclimatic studies from the western United States. In: Jones PD, Bradley RS, Jouzel J, editors. Climatic Variations and Forcing Mechanisms of the Last 2000 Years. Berlin: Springer-Verlag.

Hughes MK, Touchan R, Brown P. 1996. A multimillennial network of giant sequoia chronologies for dendroclimatology. Tucson (AZ): Tree Rings, Environment and Humanity—Proceedings of the International Conference, 225-234.

Ingram BL. 1998. Differences in radiocarbon age between shell and charcoal from a Holocene shell-mound in northern California. Quaternary Research 49:102-110.

Ingram BL, Conrad ME, Ingle JC. 1996a. Stable isotope and salinity systematics in estuarine waters and carbonates: San Francisco Bay. Geochimica et Cosmochimica Acta 60:455–467.

Ingram BL, Conrad ME, Ingle JC. 1996b. Stable isotope record of late holocene salinity and river discharge in San Francisco Bay, California. Earth and Planetary Science Letters 141:237-247.

Ingram BL, Conrad ME, Ingle JC. 1996c. A 2000-yr record of Sacramento-San Joaquin River inflow to San Francisco Bay estuary, California. Geology 24:331-334.

Ingram BL, DePaolo DJ. 1993. A 4300 yr strontium isotope record of estuarine paleosalinity in San Francisco Bay, CA. Earth and Planetary Science Letters 119:103-119.

Ingram BL, Southon JR. 1996. Reservoir ages in Eastern Pacific coastal and estuarine waters. Radiocarbon 38:573-582.

Inman DL, Jenkins SA, 1999. Climate changes and the episodicity of sediment flux of small California Rivers. Journal of Geology 107(3):251-270.

Jaffe BE, Smith RE, Torresan LZ. 1998. Sedimentation and bathymetric change in San Pablo Bay: 1856-1983. U.S. Geological Survey OFR 98-759.

James LA. 1991. Incision and morphologic evolution of an alluvial channel recovering from hydraulic mining sediment. Geological Society of America Bulletin 103:723-736.

James LA. 1993. Sustained reworking of hydraulic mining sediment in California: G.K.Gilbert's sediment wave model reconsidered. Z. Geomorphologie, N.F., Suppl. Bd, 88:49-66.

Johnstone j. 2004. Decadal cycles of ENSO amplitude and winter precipitation in northern California. Starratt SW, Blomquist NL, editors, Proceedings of the Twentieth Annual Pacific Climate (PACLIM) Workshop. Sacramento (CA): Interagency Ecological Program for San Francisco Estuary Technical Report 72, 21.

Jones TJ, Kennett DJ. 1999. Late Holocene sea temperatures along the central California coast. Quaternary Research 51:74-82.

Josselyn M. 1983. The ecology of San Francisco Bay tidal marshes: a community profile. Washington (DC): U.S. Fish and Wildlife Service FWS/OBS-83/23.

Kennett DJ, Ingram BL, Erlandson JM, Walker P. 1997. Evidence for temporal fluctuations in marine radiocarbon reservoir ages in the Santa Barbara Channel, southern California. Journal of Archaeological Science 24:1051-1059.

Knowles N. 2002. Natural and human influences on freshwater inflows and salinity in the San Francisco estuary at monthly to interannual scales. Water Resources Research 38:25-1-25-11.

Kutzbach J, Gallimore R, Harrison S, Behling P, Selin R, Laarif F. 1998. Climate and biome simulations for the past 21000 years. Quaternary Science Reviews 17:473-506.

LaMarche V Jr. 1973. Holocene climatic variations inferred from treeline fluctuations in the White Mountains, California. Quaternary Research 3:632-660.

LaMarche V Jr. 1974a. Paleoclimatic inferences from long tree-ring records. Science 183:1043-1048.

LaMarche V Jr. 1974b. Frequency-dependent relationships between tree-ring series along an ecological gradient and some dendroclimatic implications. Tree-Ring Bulletin 34:1-20.

Leavitt S. 1994. Major wet intervals in White Mountains Medieval Warm Period evidenced in ?13C of bristlecone pine tree rings. Climate Change 26:299-308.

Lightfoot K. 1997. Cultural construction of coastal landscapes: A middle Holocene perspective from San Francisco Bay. In Erlandson J. and Glassow, M. (eds), Archaeology of the California Coast during the Middle Holocene, 129-141. Series, Perpectives in California Archaeology 4, Institute of Archaeology, Univ. of California.

MacDonald G. 2004. Multiple Modes Of Long-Term Hydrological Variability: Evidence From High Resolution Lake Records And Tree-Rings [abstract]. 3rd Biennial CALFED Science Conference.

Malamud-Roam F. 2002. A late Holocene history of vegetation change in San Francisco estuary marshes using stable carbon isotopes and pollen analysis [Ph.D. Dissertation]. Available from U.C. Berkeley.

Malamud-Roam F, Ingram L. 2004. Late Holocene δ 13C and pollen records of paleosalinity from tidal marshes in the San Francisco estuary. Quaternary Research 62:134-145.

Malamud-Roam F, Ingram L, Hughes M, Florsheim JL. 2006. Late Holocene paleoclimate records from the San Francisco Bay estuary and watershed, California. Quaternary Science Reviews 25: 1570-1598.

Mann ME, Bradley RS, Hughes MK. 2000. Long-term variability in the El Niño Southern Oscillation and associated teleconnections. In: Diaz HF, Markgraf V, editors. El Niño and the Southern Oscillation. Multiscale Variability and Global and Regional Impacts. Cambridge: Cambridge University Press, 357-412.

Mantua NJ, Hare SR, Zhang Y, Wallace JM, Francis RC. 1997. A Pacific interdecadal climate oscillation with impacts on salmon production. Bulletin American Meteorological Society 78:1069-1079.

McCabe GJ, Palecki MA, Betancourt JL. 2004. Pacific and Atlantic Ocean influences on multidecadal drought frequencies in the United States. Proceedings National Academy of the Sciences 101:4136-4141.

May MD. 1999. Vegetation and salinity changes over the last 2000 years at two islands in the northern San Francisco Estuary, California. [M.A. Thesis]. Available from U.C. Berkeley.

McGann M, Sloan D, Wan E. 2002. Biostratigraphy underneath central San Francisco Bay along the San Francisco-Oakland Bay Bridge project. Menlo Park (CA): U.S. Geological Survey PP-1658, p. 11-28.

Meko DM, Caprio A, Hughes MK, Touchan R. 2004. Species dependence of dendrohydrologic drought signal in San Joaquin basin [abstract]. 3rd Biennial CALFED Science Conference.

Meko DM, Therrell MD, Baisan CH, Hughes MK. 2001. Sacramento River flow reconstructed to A.D. 869 from tree rings. Journal of the American Water Resources Association 37:1029-1038.

Meko DM, Touchan R, Hughes MK, Caprio AC. 2002. San Joaquin River flow reconstructed from tree rings [abstract]. In: West GJ, Blomquist NL, editors, Proceedings of the Nineteenth Annual Pacific Climate Workshop. Sacramento (CA): Interagency Ecological Program for San Francisco Estuary Technical Report 71, p 186.

Mensing SA, Byrne R, Michaelsen J. 1999. A 560-year record of Santa Ana fires reconstructed from charcoal deposited in the Santa Barbara Basin, California. Quaternary Research 51:295-305.

Mertes LAK, Warrick JA. 2001. Measuring flood output from 110 coastal watersheds in California with field measurements and SeaWIFS. Geology 29:659-662.

Minobe S. 1997. A 50-70 year climatic oscillation over the North Pacific and North America. Geophysical Research Letters 24:683-686.

Mount JF. 1995. California rivers and streams. Berkeley (CA): University of California Press.

Mount J, Twiss R. 2005. Subsidence, sea-level rise, and seismicity in the Sacramento-San Joaquin Delta. San Francisco Estuary and Watershed Science 3, issue 1, article 5.

Mote PW. 2003. Trends in snow water equivalent in the Pacific Northwest and their climatic causes. Geophysical Research Letters 30, doi:10.1029/2003GL0172588.

[NRC] National Research Council, Committee on American River Flood Frequencies. 1999. Improving American River Flood Frequency Analyses. Washington (DC): National Academies Press.

Newman M, Compo GP, Alexander MA. 2003. ENSOforced variability of the Pacific Decadal Oscillation. Journal of Climate 16:3853-3857.

Nichols N, Gruza GV, Jouzel J, Karl TR, Ogallo LA, Parker DE. 1996. Observed climate variability and change. In: Houghton JT, Filho LGM, Callander BA, Harris N, Kattenburg A, Maskell K, editors. Climate Change 1995: The Science of Climate Change. Cambridge University Press, 133-192.

Nichols FH, Cloern JE, Luoma SN, Peterson DH. 1986. The Modification of an estuary. Science 231:567-573.

Peterson DH, Cayan DR, DiLeo-Stevens J, Noble M, Dettinger MD. 1995. The role of climate in estuarine variability. American Scientist 83:58-67.

Peterson DH, Cayan DR, Festa JF, Nichols FH, Walters RA, Slack JV, Hager SE, Schemel LE. 1989. Climate variability in an estuary: effects of riverflow on San

Francisco Bay. In: Peterson DH, editor. Aspects of Climate Variability in the Pacific and the Western Americas, Washington (DC): American Geophysical Union Geophysical Monograph 55. p 419-442.

Porinchu DF, MacDonald GM, Bloom AM, Moser KA. 2003. Late Pleistocene and early Holocene climate and limnological changes in the Sierra Nevada, California, USA inferred from midges (Insecta: Diptera: Chironomidae). Palaeogeography, Palaeoclimatology, Palaeoecology 198: 403-422.

Roark EB, Ingram BL, Southon J, Kennett JP. 2003. Holocene foraminiferal radiocarbon record of paleocirculation in the Santa Barbara Basin. Geology 31:379-382.

Roos M. 1991. A trend of decreasing snowmelt runoff in northern California. Juneau (AK): Proceedings 59th Western Snow Conference, 29-36.

Ruddiman W. 2001. Earth's climate: past and future. New York (NY): WH Freeman Co.

[SFEP] San Francisco Estuary Project. 1992. State of the Estuary: a report on conditions and problems in the San Francisco Bay/Sacramento-San Joaquin Delta Estuary. Oakland (CA): Association of Bay Area Governments.

Schimmelmann A, Zhao M, Harvey CC, Lange CB. 1998. A large California flood and correlative global climatic events 400 Years Ago. Quaternary Research 49:51-61.

Schimmelmann A, Lange CB, Meggers BJ. 2003. Palaeoclimatic and archaeological evidence for a ~200-yr recurrence of floods and droughts linking California, Mesoamerica and South America over the past 2000 years. The Holocene 13:763-778.

Scuderi LA. 1993. A 2000-yr tree ring record of annual temperatures in the Sierra Nevada mountains. Science 259:1433-1436.

Shlemon RJ, Begg EL. 1975. Late Quaternary evolution of the Sacramento-San Joaquin Delta, California. In: Suggate RP, Cressel MM, editors. Quaternary studies. Bulletin 13, The Royal Society of New Zealand. p 259-266.

Smith, SJ, Anderson RS. 1992. Late Wisconsin paleoecologic record from Swamp Lake, Yosemite National Park, California. Quaternary Research 38:91-102.

Soutar A, Crill PA. 1977. Sedimentation and climatic patterns in the Santa Barbara Basin during the 19th and 20th centuries. Bulletin Geological Society of America 88:1161-1172.

Stahle DW, D'Arrigo RD, Cleaveland MK, Krusic PJ, Allan RJ, Cook ER, Cole JE, Dunbar RB, Therrell MD, Gay DA, Moore M, Stokes MA, Burns BT, Thompson LG. 1998. Experimental multiproxy reconstruction of the Southern Oscillation. Bulletin American Meteorological Society 79:2137-2152.

Stahle DW, Therrell MD, Cleaveland MK, Cayan DR, Dettinger MD, Knowles K. 2001. Ancient blue oaks reveal human impact on San Francisco Bay Salinity. EOS, Transactions of the American Geophysical Union 82:141.144-145.

Starratt SW. 2004. Diatoms as indicators of late Holocene fresh water flow variation in the San Francisco Bay estuary, central California, U.S.A. In: Poulin M. (Ed.) Seventeenth International Diatom Symposium, Biopress Ltd., Bristol, 371-397.

Starratt SW. 2003. Siliceous Microfossils as Proxies for Late Holocene Climate Change: The Record from Northern San Francisco Bay and the Sacramento Delta, California, USA. Abstract. In: Proceedings of XVI INQUA Conference. July, 2003. Reno, NV.

Stewart I, Cayan D, Dettinger M. 2005. Changes towards earlier streamflow timing across western North America. Journal of Climate 18:1136-1155.

Stine S. 1990. Late Holocene fluctuations of Mono Lake, eastern California. Paleogeography, Paleoclimatology, and Paleoecology 78:333-381.

Stine S. 1994. Extreme and persistent drought in California and Patagonia during medieval time. Nature 369:546-549.

Stuiver M, Reimer PJ. 1993. Extended 14C data base and revised CALIB 4.3 14C age calibration program. Radiocarbon 35:215-230.

Sullivan DG. 1982. Prehistoric flooding in the Sacramento Valley: stratigraphic evidence from Little Packer Lake, Glenn County, California [Masters Thesis]. Available from University of California, Berkeley.

Swetnam TW. 1993. Fire history and climate change in giant sequoia groves. Science 262:885-889.

[USBR] United States Bureau of Reclamation. 2002. Flood hazard analysis, Folsom Dam, Central Valley, California. Washington (DC): NTIS DIBR-224.

Zhao M, Eglinton G, Read G, Schimmelmann A. 2000. An alkenone (U37K') quasi-annual sea surface temperature record (AD 1440 to 1940) using varved sediments from the Santa Barbara Basin. Organic Geohemistry 31:903-917.